Saints 2053 Master Plan



Rector Connect – 12 July 2017

Dr Tim Nuttall





Saints 2053

- Gazing to our centenary
- Enhancing our educational mission
- Going places, creates a sense of purpose and energy
- Developing a 'big view' patterns, connections, stories
- Strategic planning, priorities, resource allocation, cash flow
- A sense of place, creating community, fostering belonging, One & All



St Stithians College is a proudly South African school, embracing diversity and offering a distinctive educational experience.

Founded in 1953 as a Methodist Church School, our Christian spirituality is central to our identity.

Our College consists of primary and secondary boys' and girls' schools, together with a co-educational junior primary school.



We are an independent, non-profit institution located on an expansive green campus in Sandton, Johannesburg.

In addition, St Stithians incorporates
Kamoka Bush School near Modimolle,
and the Thandulwazi Maths & Science Academy
on our campus.







The Landscape Master Plan celebrates an

African Highveld ecology, a sense of arrival, the presence of water, vistas, outdoor spaces, and intersecting campus zones.

The parkland campus landscape creates a natural context for, and adds character to, the school precinct.



The Buildings Master Plan creates a built environment which advances the purpose, character and synergies of a St Stithians education – learning which is engaged, holistic and experiential.

The facilities promote welcoming and multi-functional spaces, create features which are both traditional and innovative, and enable a community of best practice.



INSPIRING EXCELLENCE. MAKING A WORLD OF DIFFERENCE

Celebrating our Highveld ecology through an expansive parkland campus in Sandton, Johannesburg



- Campus Spatial Zones (categorising 105 hectares)
 - Peter Place Gate and Hurlingham Gate (incorporating Bird Sanctuary)
 - Boys' Prep and Junior Prep (with adjacent grassland)
 - Boys' College (incorporating the courts and adjacent forest and grassland)



Campus Spatial Zones (continued)

- Sports Zone (incorporating the Astros, Ridgway, Baytopp, Main Oval, Jamieson, Squash Centre, Aquatics Centre, Henning Field, Lower Dam Field)
- Girls' Schools (incorporating the tennis courts)
- Upper Campus (incorporating the dams, Middle Dam Field, Wayne Joubert Field, staff housing, Corlett Gate, One & All Gate; One & All Club, and adjacent grasslands and forest)



Celebrating our Highveld ecology through an expansive parkland campus in Sandton, Johannesburg



Water as a Campus Feature

- Celebrating a life source, an ecological treasure
- Two dams in Upper campus
- Two main waterways, converging at Peter Place
 Gate
- Water table
- Peter Place Gate water feature
- Wetlands and filtration
- Storm water



Celebrating our Highveld ecology through an expansive parkland campus in Sandton, Johannesburg



- Access and Mobility
 - Campus Entrances welcome to our world
 - Ring Road and traffic flow
 - Parking above ground,
 below ground
 - Pedestrianisation:
 drop-off areas and
 walking to school





Celebrating our Highveld ecology through an expansive parkland campus in Sandton, Johannesburg



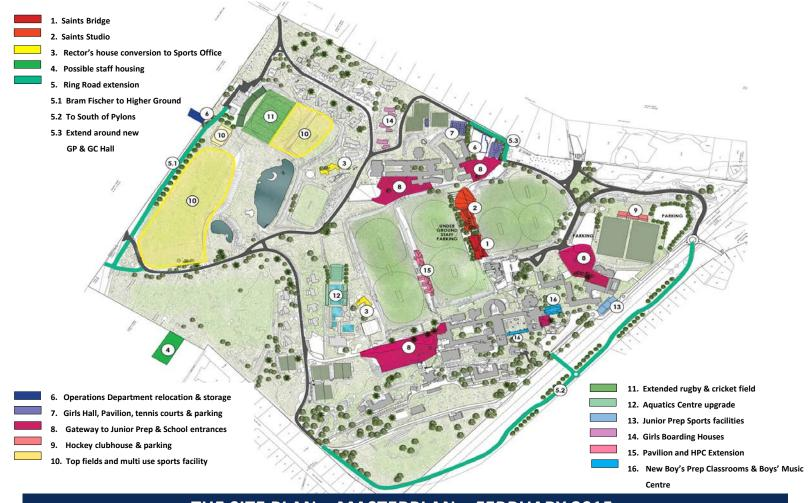
- Vegetation themes
 - Ring Road tree avenues
 - Plant palette enhancing the Highveld grassland
 ecology indigenous trees, shrubs, garden plants
 - Preserving symbolic exotic trees
 - School entrances and gardens landscaped indigenous and exotic



- Vegetation themes (continued)
 - Savannah grasslands and woodlands
 - Nature reserve flora and fauna
 - Heritage trails and look-outs
 - Walking and cycling
 - Dog-walking (nowhere else on campus)



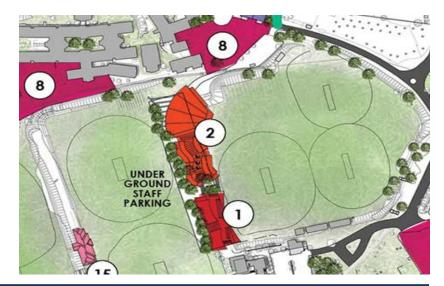





THE SITE PLAN - MASTERPLAN - FEBRUARY 2015



- The gateway of the Junior Preparatory
- Creating the H Campus, connecting the two school precincts
 - Saints Studio (Performing Arts Centre)
 - Saints Bridge, Saints Boulevard







THE SITE PLAN - MASTERPLAN - FEBRUARY 2015



- Saints Studio
 - Large foyer exhibition spaces
 - Theatre (scope to be defined)
 - Multifunctional performance space
 - Dance
 - Film
 - Music central facilities, linking to satellite music centres in schools
 - Debating chamber



Inaugural meeting, Saints Studio, 7 July 2017






- Saints Bridge, Boulevard
 - Eateries
 - Spaces for social interaction
 - Seminar rooms, learning nodes
 - Connector, synergy flow



- Two strategic questions (Strategy 2025)
 - 1. Pre-Primary School (Grades RRR and RR)
 - 2. Girls' Boarding
 - Scoping both these projects
 - Not yet approved at Council level, but conversations are beginning
 - Both need educational vision, facilities plan, business plan





THE SITE PLAN - MASTERPLAN - FEBRUARY 2015



- Staff Housing
 - Competitive advantage, key resource
 - Some options on campus
 - Viable options in Saints neighbourhood




School Entrances:

Welcome









THE SITE PLAN - MASTERPLAN - FEBRUARY 2015



- School Sub-Master Plans (landscape & built)
 - Each school is own special character within a campus aesthetic
 - Classroom modernisation: multi-purpose, technology enhancing, light and open, small spaces, larger spaces



Financing 2053

- 10-15 Year Plans
 - Currently, Facilities 2015-2030
 - Annual Capex
 - Large projects and financial models
 - Legacy donations and a community of belonging



Conclusion



